

FOREST TRAIL long-distance hiking trail in LATVIA / ESTONIA

WWW.BALTICTRAILS.EU/FOREST

1060 km



FOREST TRAIL is a long-distance hiking route that **starts in Riga** and **finishes in Tallinn.** It leads through the most forested lands in both countries and three national parks.

FOREST TRAIL is divided into **50 single-day trail sections** and each section is approximately **20 km long.**

You are free to complete any section on the route. Different trail sections have different degrees of difficulty, so everyone can choose the distance best suited for their fitness level.

FOREST TRAIL is designed as a part of the international European long-distance hiking route E11.



In Estonia, FOREST TRAIL is identified as METSA MATKARADA

> In Latvia, FOREST TRAIL is identified as MEŽTAKA

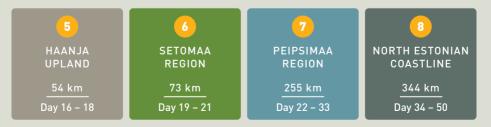
FOREST TRAIL IN LATVIA:

Rīga – Vangaži – Sigulda – Līgatne – Cēsis – Valmiera – Strenči – Gaujiena – Trapene – Ape – Korneti



FOREST TRAIL IN ESTONIA:

Haanja – Vana-Vastseliina – Värska – Räpina – Alatskivi – Mustvee – Kauksi – Toila – Kunda – Loksa – Maardu – Tallinn







LATVIA RIGA AND RIGA REGION

THE PICTURESQUE CONTRAST REGION – FROM TOWERS TO FORESTS AND CLIFFS

Old Riga – Rāmkalni, 56 km, Day 1 – 3

The city of Riga is surrounded by forests, which means that if you begin your hike in the heart of the city, in a couple of hours you will find yourself in a beautiful coniferous forest. The trail leads through a wooded coastal dune area, along Gauja River and along a historical postal road which was once used to travel to neighbouring countries. In early summer, the meadows show a magnificent display of blooming catchflies.



HIGHLIGHTS OF RIGA AND RIGA REGION

- Old Riga UNESCO World heritage site
- Freedom Monument and Latvian National Opera House
- Riga Central Market historical aircraft (zeppelin) hangars
- The cultural and natural heritage of Vermane Garden park
- Art Nouveau buildings on Terbatas Street
- The Ethnographic Open-Air Museum of Latvia
- Riga water supply museum industrial heritage
- Garden of Artists by Anna Ludiņa
- Inčukalns Hunting Palace
- Hunting trail and Inčukalns Velnala (Devil's) Cave








LATVIA GAUJA NATIONAL PARK

GAUJA VALLEY – MOST IMPRESSIVE ANCIENT RIVER VALLEY IN LATVIA

Rāmkalni - Valmiera, 112 km, Day 4 - 8

For some 100 km, FOREST TRAIL stretches through the ancient valley of Gauja River and Gauja National Park. The banks of the Gauja River reveal colourful sandstone outcrops which are reflected in the water. The sights are most wonderful in springtime, when bird cherry trees are in full bloom, and in autumn, as the trees turn red and yellow. The ancient valley of Gauja River has a distinctive terrain relief that can fluctuate up to 80 m. The largest part of the road leads through forest paths, along the river, and exits the woods in Līgatne and Sigulda.







LATVIA NORTHERN GAUJA FORESTLAND

MOST UNTOUCHED FOREST REGION OF VIDZEME

Valmiera – Trapene, 123 km, Day 9 – 13

One of the least populated and most densely forested areas on FOREST TRAIL. The forests are abundant in mushrooms and berries, birds and wild animals. Here Gauja, the longest river in Latvia, curves along inland dune ranges which are covered in scarce, transparent pine forests. The land is covered in white reindeer moss which enchants the forest with a bright, sun-lit hue. Climb to the peaks of the hills to take in the panorama in its full splendour: river bends, vast meadows and ancient, majestic oak trees. Here you can see the typical Latvian landscape with individual farmsteads enclosed by forests and fields.

HIGHLIGHTS OF NORTHERN GAUJA FORESTLAND

- **Park of Senses** on the bluffs of the Gauja River trail in the trees and barefoot trail in Valmiera city
- The bridge over the Gauja River next to Strenči
- Strenči a town with ancient rafter traditions
- Seda a town built in socialist urban style, featuring classical architecture of Stalin's era
- Cirgali inland dunes and a viewing tower
- Castle of Zvārtava a Neogothic castle built in 1881
- Trapene larch alley
- Kalamecu Markūzu ravines magnificent ravines with waterfalls and a cave-like niche









LATVIA VECLAICENE FORESTLAND

MOST BEAUTIFUL NORTH LATVIAN HIGHLANDS

Trapene – Korneti, 44 km, Day 14 – 15

FOREST TRAIL stretches over the hillocks of Alūksne. This is one of the most difficult hiking sections, since the area is hilly. There are many glacial ravines and hills featuring panoramic views stretching all the way to Estonia and Munamägi. The highest hills are castle hills with thousands of years of history, which were purposefully selected for their high ground so that any hostile armies could be seen far away. In this section, FOREST TRAIL takes a small detour through Paganamaa or Devil's Land in Estonia, where hikers will find a viewing tower overlooking the picturesque forest lakes. The scenery is most beautiful in spring, when dandelions are in bloom, and in autumn, as leaves turn red.

HIGHLIGHTS OF VECLAICENE FORESTLAND

- Landscapes of Alūksne hillocks with hills and lakes
- Historical centre of Ape dolomite buildings and cobblestones
- Kornetu Peļļu subglacial bed one of the most impressive in Latvia
- **Drusku castle mound** and Dzērve hill watchtower
- Witches' Cliffs on the bank of the Vaidava River







ESTONIA HAANJA UPLAND

SUUR MUNAMÄGI IN HAANJA NATURE PARK -THE HIGHEST PEAK IN THE BALTICS

Loogamäe – Vana-Vastseliina, 54 km, Day 16 – 18

The best view of the 50 km wide landscape of Haanja Upland opens from the Suur Munamägi viewing tower. Suur Munamägi reaches 318 m above sea level, and it is the highest peak in the Baltic states. FOREST TRAIL leads through minor rural roads here, along farmsteads. Forests in this region alternate with agricultural land.



HIGHLIGHTS OF HAANJA UPLAND

- Haanja Nature Park diverse landscapes and beautiful nature
- Suur Munamägi viewing tower
- Cafe at the highest peak in the Baltic states
- Traditional smoke sauna UNESCO intangible cultural heritage
- Nopri farmstead local dairy producer
- Vastseliina Bishop's Castle Ruins and Pilgrim's House
- National Geographic yellow frames in the villages of Haanja and Vana-Vastseliina





ESTONIA SETOMAA REGION

SETOMAA – DIVERSE NATURE COMBINED WITH AUTHENTIC CULTURE

Vana Vastseliina – Ristipalo, 73 km, Day 19 –21

Setomaa or "the Land of Setos" is inhabited by Setos – an ethnographic group with specific ancient traditions and a unique language dialect. FOREST TRAIL hikers can visit the traditional Setos homestead and enjoy Setos cuisine. The forests of the region are especially charming in early autumn, when the ground is coloured lilac by the blooming heather. One of the most beautiful sections of the trail in Setomaa leads along the Piusa River, where the river is surrounded by sandstone outcrops. Located at the Värska Bay, underneath a beautiful pine forest there is Värska resort with its sanatorium and SPA which use the strengths of local nature: mineral water and lake mud. Värska mineral water is well known in Estonian and elsewhere.







- Unique culture traditions, architecture, handicrafts, language, cuisine
- Seto leelo Seto traditional polyphonic singing, UNESCO intangible cultural heritage
- Forest sites for picking wild mushrooms and berries
- Valley of the Piusa River, caves and bats
- Härma Walls Estonia's highest Devonian sandstone outcrop
- Mustoja Landscape Protection Area
- Seto museums in Värska, Saatse and Obinitsa
- Värska mineral water and healing mud
- National Geographic yellow frames in the villages of Obinitsa and Podmotsa







ESTONIA **PEIPSIMAA REGION**

Ristipalo – Kuremäe, 255 km, Day 22 – 33

Lake Peipus is so large that it could be mistaken for sea. FOREST TRAIL leads along the shores of the lake, passing through villages that are linked together by long streets. The streets are packed with rows of colourful houses. An influence of Orthodox culture can be sensed in the way these villages are constructed. Since the time of the Russian Emperor Tsar Nicholas, a tradition of growing onions persists in this region, and often people sell strings of home-grown onions on street sides. Visitors can buy fresh fish from Lake Peipus in shops or enjoy delicious meals served in local restaurants. As FOREST TRAIL reaches the northern shore of Lake Peipus, the route stretches along a sandy beach for two days.



HIGHLIGHTS OF PEIPSIMAA REGION

- **Peipus** the fourth largest lake in Europe
- Kavastu Ferry the only manually powered ferry in the Baltic states
- Emajõe wetland with a wooden footpath
- Varnja, Kolkja, Kallaste, Mustvee – Old Believers' villages, where onions are traditionally grown
- Fishing traditions and fish restaurants in Lake Peipus area

- Alatskivi castle
- Kallaste sandstone cliffs
- Lake Peipus lighthouses
- Avinurme handicraft centre
- Sandy beach on the northern shore of Lake Peipus
- Alutaguse National Park is one of the most densely wooded and swampy areas in Estonia
- Kuremäe Monastery a popular pilgrimage place





ESTONIA NORTH ESTONIAN COASTLINE

LAHEMAA NATIONAL PARK, WATERFALLS, STONES AND CLIFFS

Kuremäe – Tallinn, 344 km, Day 34 – 50

In the Northern Estonia section of the route, nature becomes harsher and increasingly Nordic. Here you can see the glacial boulders the size of a house, sparsely populated islands with pristine scenery, as well as waterfalls that are quite wide and tall for the Baltic region. The North Estonian Klint is a long rocky outcrop on the coast of the Baltic Sea. Walking on the shore of the Gulf of Finland a spectacular landscape of both rocky and sandy beaches may be observed. Lahemaa National Park is characterised by many bays, peninsulas, forests and villages of rich cultural heritage. FOREST TRAIL passes through the typical Estonian juniper fields and into the suburbs and the centre of Tallinn.

HIGHLIGHTS OF NORTH ESTONIAN COASTLINE

- The North Estonian Klint - the most impressive outcrop in the Baltics
- Waterfalls and the largest boulders of Northern Europe
- Industrial heritage in **Kunda**
- Lahemaa the oldest national park in the Baltic States
- Altja a traditional fishing village

- Käsmu a popular Estonian sea captains ' village
- Purrekkari Cape the northernmost point of the Estonian mainland
- Military heritage coastal fortifications
- **Pirita** the most popular resort and Olympic centre in Tallinn
- Old Town of Tallinn UNESCO heritage site





GENERAL INFORMATION ABOUT LATVIA & ESTONIA

	ESTONIA	LATVIA
Capital	Tallinn	Riga
Territory km ²	45 227	64 573
Population	1 318 700	1 950 000
Population density: inhabitants per km ²	28.8	30.02
Forest area (Mill. Ha)	2.33	3.38
Language	Estonian. Inhabitants also speak English, German or Russian.	Latvian. Inhabitants also speak English, German or Russian.
Currency	EUR	EUR
Country code	+ 372	+ 371
Local time	GMT + 2 hours	GMT + 2 hours

GETTING THERE & AROUND

It is very easy to visit Latvia and Estonia in one trip for a variety of reasons: relatively short travelling distances between and within the countries due to their relatively small size, no border formalities between them since they both belong to the European Union and the same time zone, the same currency, and similar climate.

The main airports are located in the capitals: Tallinn and Riga. Ferry ports are located in the cities of Tallinn in Estonia, and Riga, Liepāja and Ventspils in Latvia, local ferries connect the Estonian islands with the mainland. There are good bus services between Riga and Tallinn. Tickets are also available to buy online.

Sites on the route can be reached by rented car, public transportation or through a pick-up service from the accommodation provider. When travelling by local public transportation it is recommended to check schedules in advance and pre-arrange pick-up transfers from bus or train stations with the hosts in the countryside.



LATVIA

Riga www.riga-airport.com Liepaja www.liepaja-airport.lv

ESTONIA

Tallinn www.tallinn-airport.ee Tartu www.tartu-airport.ee Kuressaare www.kuressaare-airport.ee Kärdla www.kardla-airport.ee Pärnu www.parnu-airport.ee



COACHES

Lux Express: www.luxexpress.eu Ecolines: www.ecolines.eu



CAR RENTAL

Avis, Budget, Sixt, Hertz and other international car rental companies.



LOCAL BUSES AND TRAINS

LATVIA

Enquiry service, including public transport: www.1188.lv

Buses: www.autoosta.lv

Trains: www.pv.lv

ESTONIA

Buses: www.tpilet.ee (regional transport tickets online);

www.peatus.ee (route search, city transport, regional transport).

Trains: www.elron.ee



Stenalines

Passenger transport services from Germany, Travemunde to Liepaja (LV) and from Sweden, Nynashamn to Ventspils (LV). www.stenaline.lv

Tallink Silja Line

The leading provider of high-quality minicruise and passenger transport services in the northern Baltic Sea region. Routes: Helsinki – Tallinn, Helsinki – Stockholm, Riga – Stockholm, Tallinn – Stockholm. www.tallinksilja.com

Viking Line

A market-leading brand in passenger traffic on the northern Baltic Sea. Route: Tallinn – Helsinki. www.vikingline.com

Eckerö Line

Estonian ferry line and a travel agency. Route: Tallinn – Helsinki www.eckeroline.ee/en

Local ferries in Estonia

Local ferries operate between the islands and mainland Estonia:

• Aegna, Prangli and other small islands www.veeteed.com

• Naissaar www.monica.ee

• Muhumaa, Hiiumaa and Saaremaa www.praamid.ee

THE CAPITAL CITIES TALLINN

Tallinn is a medieval Hanseatic town situated side by side with the 21st century city of modern glass buildings. The Old Town of Tallinn is an outstanding and exceptionally well preserved example of a medieval northern European trading city and a UNESCO World Heritage site.

Tallinn Tourist Information Centre:

Niguliste 2, 10146 Tallinn, Estonia Phone: + 372 645 7777 www.visittallinn.ee

RIGA

Riga is the metropolis of the Baltics, featuring a picturesque medieval old town, a UNESCO World Heritage Art Nouveau architecture, and a modern city that has maintained its' close connection with the nature. Many parks within the city, river Daugava, woods and lakes of the region makes it a destination of every interest.

Riga Tourist Information Centre: Rātslaukums 6, Riga, Latvia Phone: +371 6703 7900 www.LiveRiga.com

GOOD TO KNOW:

- There are Tourist Information Centres in cities, towns and many rural villages. They offer maps, guidebooks, guide services and advice to tourists.
- Major payment cards in use: Cash and card payments are accepted in shops. When visiting the countryside, it is advised to be prepared for using cash as card payments might not be accepted in all places. ATMs are easy to find in cities and towns.
- **People in cities and young people usually speak English** as their first foreign language. In the countryside, older generations might not speak any foreign languages. Even if so, out of their natural hospitality they will always do their best to understand visitors and take good care.
- Prepaid SIM-cards are available from grocery stores and other distributors.
- There is a good Wi-fi network coverage, however, in some remote rural areas internet might not always be available.
- Tap water is drinkable.

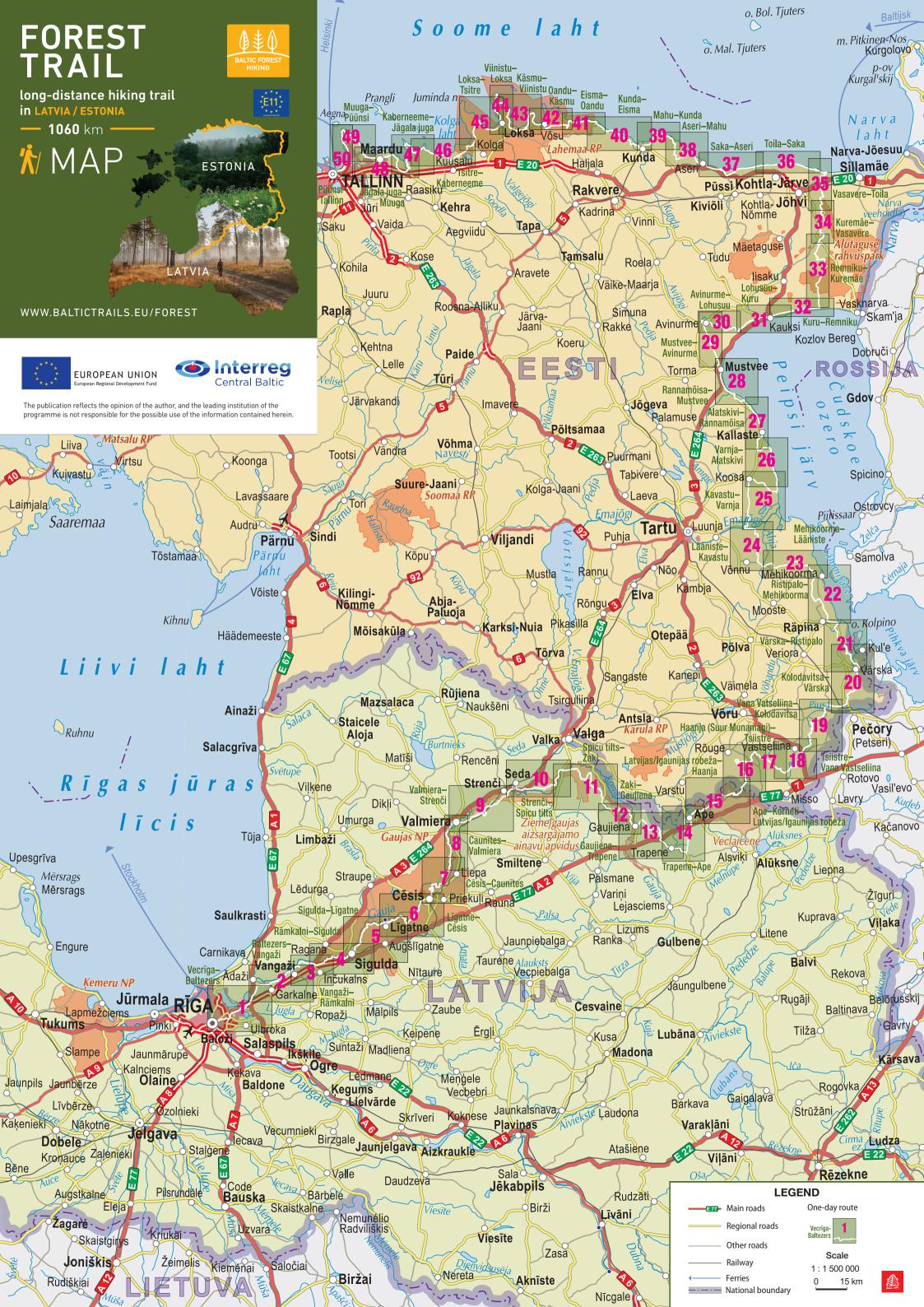


INFORMATION ABOUT LATVIA & ESTONIA

www.visitestonia.com – official tourism website of Estonia www.latvia.travel – official tourism website of Latvia www.maaturism.ee – Estonia Rural Tourism Organisation www.celotajs.lv – Latvian Country Tourism Association



The publication reflects the opinion of the author, and the leading institution of the programme is not responsible for the possible use of the information contained herein.





FOREST TRAIL is divided into eight regions that feature different landscapes, terrains, natural heritage sites that contribute to the hiking experience. These eight regions are Riga and Riga region, Gauja National Park, Northern Gauja Forestland, Veclaicene Forestland, Haanja Upland, Setos Land, Lake Peipus shore, and North Estonia coastline. The description of each region notes the most popular and attractive sites along FOREST TRAIL.

The map shows the entire FOREST TRAIL route and its eight regions. Next to each single-day section you will find the distance to be covered, estimated time, degree of difficulty, and populated areas along the route.



1 LATVIA RIGA AND RIGA REGION

THE PICTURESQUE CONTRAST REGION - FROM TOWERS TO FORESTS AND CLIFFS

Old Riga – Rāmkalni, 56 km, Day 1 – 3

Day	×. ~	•••• (km)	(L) (h)	Difficulty	© ₽ ••••
1.	VECRĪGA - BALTEZERS	19	6-8		Rātslaukums – Kaļķu street – Inženieru street – Vērmane Garden park – Tērbatas street – Tallinas street – Krišjāņa Barona street – Pērnavas street – Zemitāni railway station pedestrian bridge – Ieriķu street – Kastrānes street – Raunas street – Ķeguma street – Biķernieku forest – Šmerlis – Šmerļa forest – Brīvības avenue – Melderu street – Rožu street (avenue) – Rīgas-Siguldas highway pedestrian-cycle path – Senču avenue – Baltezers
2.	BALTEZERS - VANGAŽI	22	7–9		Baltezers (Senču avenue – Mētru street – Alderu street – Kanāla street) – Alderi – Garkalne – Āņi – Romantika – Vangaži
3.	VANGAŽI - RĀMKALNI	15	5–7		Vangaži – Pavēji – Kārļzemnieki – Rāmkalni

2 LATVIA GAUJA NATIONAL PARK

GAUJA VALLEY - MOST IMPRESSIVE ANCIENT RIVER VALLEY IN LATVIA

Rāmkalni – Valmiera, 112 km, Day 4 – 8

Day	\sim	•••• (km)	(h)	Difficulty	● • • • •
4.	RĀMKALNI - SIGULDA	19	6-8		Leisure park "Rāmkalni" – Gauja – Viesulēni – Kaķīši – Sigulda (across Kalna, Šveices and Ausekļa streets)
5.	SIGULDA - LĪGATNE	24	8-10		Sigulda (Pils street – Līvkalna street – Miera street) – Līgatne nature trails – Līgatne (across Dārza and Brīvības streets).
6.	LĪGATNE - CĒSIS	26	8-10		Līgatne (Brīvības street – Gaujas street) – Skaļupes trail – Skaļupes – Ķūķu cliff – Amatas geological trail – Zvārtes cliff – V329 road (up to Krustkalni) – Rakši – Meijermuiža – Cīrulīši nature trails – Cēsis (Gaujas street)
7.	CĒSIS - CAUNĪTES	23	7-9		Cēsis (Peldu street – Dzirnavu street – Upes street) – water camp "Lenči" – Ērģeļu cliffs – Pieškalni – Rāmnieki – "Caunītes"
<mark>8</mark> .	CAUNĪTES - VALMIERA	20	6-8		"Caunītes" – Sietiņiezis – Valmieras bypass – Jumaras street – Leona Paelges street – "Dzelzītis" – Plostnieku street

3 LATVIA NORTHERN GAUJA FORESTLAND

MOST UNTOUCHED FOREST REGION OF VIDZEME

Valmiera – Trapene, 123 km, Day 9 – 13

Day	\sim	•••• (km)	(h)	Difficulty	● ● ●
9.	VALMIERA - STRENČI	29	1 long day or 2 days		Valmiera (Cēsu street) – Atpūtas park – Vanšu bridge – Enerģētiķis – Brenguļi – Pūpoli – Ūdriņi – Gauja bridge next to Strenči (Trikātas street)
10.	STRENČI - SPICU BRIDGE	27	1 long day or 2 days		Gauja nature trail – Kauči – Oliņas – Spicu bridge
11.	SPICU BRIDGE - ZAĶI	31	1 long day or 2 days		Spicu bridge – Kokšu lakes – Cirgaļu dunes – Zaķi
12	ZAKI - GAUJIENA	15	5-7		7aki – 7vārtava – Gauijena

5 ESTONIA HAANJA UPLAND SUUR MUNAMÄGI IN HAANJA NATURE PARK – THE HIGHEST PEAK IN THE BALTICS Loogamäe – Vana Vastseliina, 54 km, Day 16 – 18							
Day	×. ~	•••• (km)	(h)	Difficulty	© 7		
16.	LOOGAMÄE - HAANJA (SUUR MUNAMÄGI)	23	7-9		Loogamäe - Luutsniku - Viitina - Haanja		
17.	HAANJA (SUUR MUNAMÄGI) - TSIISTRE	12	4-6		Haanja - Kirbu - Pari - Tsiistre		
<mark>18.</mark>	TSIISTRE - VANA-VASTSELIINA	19	6-8		Tsiistre - Möldre - Vana-Vastseliina		
ESTONIA SETOMAA REGION SETOMAA REGION – DIVERSE NATURE COMBINED WITH AUTHENTIC CULTURE Vana – Vastseliina – Ristipalo, 73 km, Day 19 –21							
AU Van	THENTIC CULTURE a – Vastseliina – Ristipa		3 km, D)ay 19 –2	1		
AU	THENTIC CULTURE na – Vastseliina – Ristip:						
AU Van	THENTIC CULTURE a – Vastseliina – Ristip: Vana-VASTSELIINA – KOLODAVITSA	alo, 73	3 km, D)ay 19 –2	1		
AU Van Day	THENTIC CULTURE a – Vastseliina – Ristip Vana-VASTSELIINA -	alo, 73	3 km, D	ay 19 –2 Difficulty	1 Vana-Vastseliina - Piusa River valley - Lindsi - Obinitsa -		
AU Van ^{Day}	THENTIC CULTURE a – Vastseliina – Ristip: VANA-VASTSELIINA – KOLODAVITSA KOLODAVITSA –	alo, 73 (km) 26	3 km, D	Day 19 –2 Difficulty	Yana-Vastseliina - Piusa River valley - Lindsi - Obinitsa - Piusa - Kolodavitsa		
AU Van Day 19. 20. 21. 7 FIS	THENTIC CULTURE a – Vastseliina – Ristipi VANA-VASTSELIINA - KOLODAVITSA KOLODAVITSA - VÄRSKA	alo, 73 [km] 26 22 25 PSI 0 ONI	3 km, D () (h) 8-10 7-9 8-10 MAA ON RC	Day 19 –2 Difficulty	1 Vana-Vastseliina - Piusa River valley - Lindsi - Obinitsa - Piusa - Kolodavitsa Kolodavitsa - Säpina - Õrsava - Värska Värska - Laossina - Toomasmäe - Varesmäe - Ristipalo		
AU Van Day 19. 20. 21. 7 FIS	THENTIC CULTURE a – Vastseliina – Ristipi VANA-VASTSELIINA – KOLODAVITSA KOLODAVITSA – VÄRSKA – RISTIPALO ESTONIA PEI SHING VILLAGES ANI tipalo – Kuremäe, 255 k	alo, 73 [km] 26 22 25 PSI 0 ONI	3 km, D () (h) 8-10 7-9 8-10 MAA ON RC	Day 19 –2 Difficulty	1 Vana-Vastseliina - Piusa River valley - Lindsi - Obinitsa - Piusa - Kolodavitsa Kolodavitsa - Säpina - Õrsava - Värska Värska - Laossina - Toomasmäe - Varesmäe - Ristipalo		
AU Van Day 19. 20. 21. 7 FIS Rist	THENTIC CULTURE a - Vastseliina - Ristipa VANA-VASTSELIINA - KOLODAVITSA KOLODAVITSA - VÄRSKA VÄRSKA - RISTIPALO ESTONIA PEI SHING VILLAGES AND	alo, 73 (km) 26 22 25 PSII C ONI km, Da	3 km, D () (h) 8-10 7-9 8-10 MAA ON RC ay 22 –	Day 19 –2 Difficulty	1 Vana-Vastseliina - Piusa River valley - Lindsi - Obinitsa - Piusa - Kolodavitsa Kolodavitsa - Säpina - Õrsava - Värska Värska - Laossina - Toomasmäe - Varesmäe - Ristipalo		
AU Van Day 19. 20. 21. 7 FIS Rist	THENTIC CULTURE a – Vastseliina – Ristipi VANA-VASTSELIINA – KOLODAVITSA KOLODAVITSA – VÄRSKA – RISTIPALO ESTONIA PEI SHING VILLAGES ANI tipalo – Kuremäe, 255 k	alo, 73 (km) 26 22 25 PSII O ONI km, Da	3 km, D () (h) 8-10 7-9 8-10 MAA ON RC ay 22 –	Difficulty	1 Vana-Vastseliina - Piusa River valley - Lindsi - Obinitsa - Piusa - Kolodavitsa Kolodavitsa - Säpina - Õrsava - Värska Värska - Laossina - Toomasmäe - Varesmäe - Ristipalo NON Poop		

	LAANISTE			
24.	LÄÄNISTE - KAVASTU	20	7-9	Lääniste - Aruaia - Kavastu
25.	KAVASTU - VARNJA	31	10-12	Kavastu - Viira - Tähemaa - Põdra - Koosa - Vanaussaia - Varnja
26.	VARNJA - ALATSKIVI	19	6-8	Varnja - Kasepää - Kolkja - Nina - Alatskivi
27.	ALATSKIVI - RANNAMÕISA	19	6-8	Alatskivi - Pusi - Kallaste - Kodavere - Rannamõisa
28.	RANNAMÕISA - MUSTVEE	19	6-8	Rannamõisa - Omedu - Kasepää - Tiheda - Kükita - Raja - Mustvee
29.	MUSTVEE - AVINURME	20	7-9	Mustvee - Avinurme
30.	AVINURME - LOHUSUU	16	5-7	Avinurme - Separa - Lohusuu
31.	LOHUSUU - KURU	17	6-8	Lohusuu - Rannapungerja - Kauksi - Kuru
32.	KURU - REMNIKU	15	5-7	Kuru - Uusküla - Katase - Alajõe - Remniku
33.	REMNIKU - KUREMÄE	30	10-12	Remniku - Kaatermu - Kaidma - Kuremäe

ESTONIA NORTH ESTONIA COASTLINE LAHEMAA NATIONAL PARK, WATERFALLS, STONES AND CLIFFS

Kuremäe – Tallinn, 344 km, Day 34 – 50

14.	ZAŅI GAUJIENA	15	5-7	
13.	GAUJIENA - TRAPENE	21	7-9	Gaujiena – Līzespasts – Trapene

4 LATVIA VECLAICENE FORESTLAND

MOST BEAUTIFUL NORTH LATVIAN HIGHLANDS

Trapene – Korneti, 44 km, Day 14 – 15

Day	×. ~	•••• (km)	(L) (h)	Difficulty	0 P •••••
14.	TRAPENE - APE	19	6-8		Trapene – Ādams – Ape
15.	APE - KORNETI - LATVIAN/ ESTONIAN BORDER	25	8-10		Ape - Dauškāni - Peļļi - Paganamaa (In Estonia) – Renci – Druskas – Korneti – Latvian/Estonian border



• - easy • - medium • - hard



Day	\checkmark	•••• (km)	(h)	Difficulty	© ₽ ••••
34.	KUREMÄE - VASAVERE	16	5-7		Kuremäe - Konsu - Vasavere
35.	VASAVERE - TOILA	25	8-10		Vasavere - Oru - Voka - Toila park - Toila
36.	TOILA - SAKA	21	10-14		Toila - Martsa - Valaste - Ontika - Saka
37.	SAKA - ASERI	22	8-10		Saka - Moldova - Purtse - Liimala - Aseri
38.	ASERI - MAHU	20	7-9		Aseri - Kalvi - Kurna - Koila - Mahu
39.	MAHU - KUNDA	18	6-8		Mahu - Männiku - Letipea - Lontova - Kunda
40.	KUNDA - EISMA	19	6-8		Kunda (Kasemäe põik - Kalda - Koidu - Toolse tee) - Toolse - Karepa - Eisma
41.	EISMA - OANDU	16	5-7		Eisma - Vainupea - Mustoja - Altja - Oandu
42.	0ANDU - KÄSMU	18	6-8		0andu - Vosu - Käsmu
43.	KÄSMU - VIINISTU	26	8-10		Käsmu - Eru - Vihasoo - Kasispea - Turbuneeme - Viinistu
44.	VIINISTU - LOKSA	20	7-10		Viinistu - Purekkari - Pärispea - Suurpea - Loksa - Kuivoja
45 .	LOKSA - TSITRE	21	7-9		Kuivoja - Hara - Pedaspea - Pudisoo - Tsitre
46.	TSITRE - KABERNEEME	22	8-10		Tsitre - Muksi - Põhja - Salmistu - Haapse - Kaberneeme
47.	KABERNEEME - JÄGALA WATERFALL	24	8-10		Kaberneeme - Ihasalu - Neeme - Jägala-Joa - Jägala waterfall
48.	JÄGALA WATERFALL - MUUGA	20	7-9		Jägala waterfall - Koogi - Muri - Ülgase - Kallavere - Muuga
49 .	MUUGA - PÜÜNSI	19	6-8		Muuga - Randvere - Leppneeme - Rohuneeme - Püünsi
50.	PÜÜNSI - TALLINN	17	6-8		Püünsi - Pringi - Haabneeme - Pirita - Tallinn